
# **Adamstown Strategic Development Zone**





# Welcome

# **SDZ Project Management**

**Welcome** to the ninth annual report of the Adamstown Strategic Development Zone Planning Scheme.

This report has been prepared by the Adamstown Project Team and is a review of progress made over the course of 2012 in implementing the Adamstown Planning Scheme. Previous Annual Reports can be viewed or downloaded on our website <a href="https://www.adamstown.ie">www.adamstown.ie</a>.

# **Opening Statement**

The main focus for the development in 2012 was on completing existing development phases. 34 new homes were completed and occupied within the Adamstown Castle, Square and The Paddocks areas during 2012. No new residential phases were commenced in 2012.

Significant progress has been made on taking completed sections of the development into the Council's management. The residential areas of Adamstown Castle phases 1 and 2, and key elements of the road infrastructure including Adamstown Way, Station Road, Adamstown Link Road and part of Adamstown Avenue have been taken into the management of South Dublin County Council. It is anticipated that the first phase of The Paddocks will be formally offered to South Dublin County Council in 2013.

No planning applications were submitted to South Dublin County Council during 2012. Permission was granted in February 2012 for amendments to residential development permitted within the Adamstown Square area. This development commenced in November 2012.

### Contact Us:

The Project Team is available to answer general queries in relation to the Adamstown SDZ by telephone on (01)4149000 or by email via the Adamstown website www.adamstown.ie.

Contents:	
Welcome	2
SDZ Project Management	2
Adamstown Community and Education	2-3
Planning Applications and Overview of Development	3-4
Transport	5
Infrastructure Progress	
Looking Forward to 2013	8

## **Development Agency**

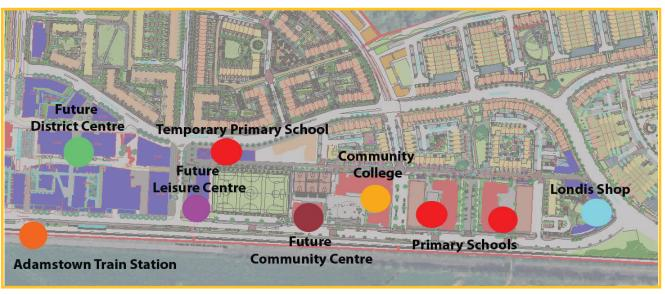
South Dublin County Council is the Development Agency responsible for overseeing the implementation of the Adamstown SDZ Planning Scheme.

# **Adamstown Steering Group**

The Adamstown Steering Group was established in 2003. The Steering Group is comprised of local elected members and representatives of statutory agencies. The Steering Group met once in 2012 to review and monitor the implementation of the Adamstown Planning Scheme. Minutes of the Adamstown Steering Group meetings can be viewed on <a href="https://www.adamstown.ie">www.adamstown.ie</a>.

# **Adamstown Project Team**

The South Dublin County Council Adamstown SDZ Project Team was established in 2003. The team is responsible for overseeing and monitoring the implementation of the Adamstown Planning Scheme. The team is responsible for promoting development that is consistent with the Planning Scheme, for monitoring development on site and for working with the Adamstown Developers. Representatives of the team visit the site regularly to monitor development and progress reports are posted on the Adamstown website <a href="www.adamstown.ie.">www.adamstown.ie.</a>



SDZ Map showing location of schools and leisure campus December 2012

# **Adamstown Education and Community**

## **Adamstown Education and Community**

The Adamstown Castle schools and leisure campus provides a focus for education in the southern area of Adamstown. The campus contains two 16 classroom primary schools, Adamstown Castle Educate Together and St. John the Evangelist N.S. and a secondary school Adamstown Community College.

Esker Educate Together N.S. is located on a site fronting Adamstown Avenue. This is a temporary school building catering for a demand arising from the wider Lucan area. The Department of Education and Skills proposes to construct a permanent facility for this school in the Lucan area.

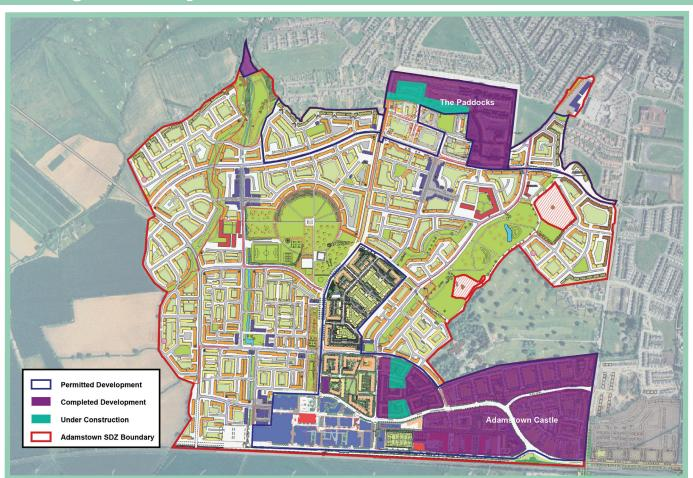
Sports halls in the St. John the Evangelist and Adamstown Educate Together schools are available for community use and house a range of activates after school hours. Planning permission was granted for a community centre and sports hall in 2007 and for a sports and leisure building in 2008. No construction has commenced on these facilities to date.

# **Community Highlights**

South Dublin County Council has continued to work with the community in Adamstown in 2012. The Environmental Services Department worked with the Adamstown Castle Educate Together N.S. in 2012 to pilot a Social Credit's Scheme that rewards persons or groups that carry out pro-environmental actions with credits against other services. A School Garden was developed at Adamstown Castle ETNS.

The Community Department will continue to work with the Adamstown Community in 2013, working to establish community groups to coordinate on environmental management as areas come into Council management.

# Planning and Development as of December 2012



SDZ Map showing location of all Planning Applications permitted to date December 2012

# **Planning Applications 2012**

During the course of 2012, there were no new planning applications submitted on lands within the Adamstown SDZ.

Discussion are ongoing with Maplewood Development in relation to amending the previously permitted Phase 2A (SDZ07A/0001) and 2B (SDZ08A/0005) of The Paddocks development. No application has been submitted to date.

# Overview of Residential and Commercial Development to date December 2012

Residential activity continued to moderate during 2012 and no new phases of residential development commenced during this period. Residential activity was primarily focused within the Adamstown Square Development Area situated in the southern area of Adamstown and the Airlie Stud (The Paddocks) Development Area in the northern area of Adamstown.

A total of 34 residential units were occupied during 2012. The overall number of residential units permitted is now at 3,247 units, representing almost one third (32%) of the total residential units (10,150) permissible within the Adamstown SDZ lands.

# Summary of total Residential Development to date in Adamstown SDZ Development Area Units Granted Units Commenced Units externally completed (at final snagging stage) Units Occupied

Table 1. Summary of total residential development at the end of December 2012

68

1249

1400

3247



Residential Development within Adamstown Castle

A wide range of residential unit types and sizes have been permitted throughout the Adamstown development.

Types of Residential Development to date in Adamstown SDZ Development Area		1249
Type of units complete / occupied	Houses	407
	Duplex	563
	Apartments	279
Size of units complete	1 bed	42
	2 bed	333
	3 bed	792
	4 bed	77
	5 bed	5

Table 1. Overview of types of residential development at the end of December 2012

The focus for 2012 is likely to be on delivering a new compact family housing model in Adamstown Square 2, Square 3 and The Paddocks which will make a strong contribution to the establishment of a sustainable community within Adamstown.

## Taking in Charge 2012

During 2012 good progress was made regarding the Taking in Charge of the completed residential areas within Adamstown. Adamstown Castle phases 1 and 2, were formally taking in charge by South Dublin County Council during 2012. In addition to these residential developments a number of key elements of road infrastructure, Adamstown Avenue, Adamstown Way, Station Access Road and the Adamstown Link Road have also been formally taking in Charge by South Dublin County Council.

It is also expected that the first two phases of residential developments within The Paddocks area will also be completed to taking in charge standard so that the formal process can proceed for these residential areas during 2012.

# Commercial development 2012

To date, over 55,000 sq.metres of commercial development has been approved in Adamstown. Approved developments include four childcare facilities, four retail units, an office building and a sports and leisure building. The majority of commercial development permitted to date was granted within the first phase of Adamstown District Centre in July 2008. Currently there is a Londis convenience store, restaurant / café and hair and beauty salon, operating from the Adamstown Castle Sentinal Building, located at the junction of Adamstown Avenue and Station Road as you enter Adamstown from the Adamstown Link Road.



Commercial Development within the Sentinal Site

Commercial / Retail Development	
Floorspace permitted	55700.6m2
Floorspace completed / occupied	1289m2

Table 3 Overview of Commercial Development to end of December 2012

In 2012 the Adamstown developers continued negotiations with potential anchor tenants in relation to the delivery of a supermarket in Adamstown. Discussions are also ongoing with the HSE in relation to provision of a Primary Health Care Centre within Adamstown District Centre.

# **Transport**

### **Rail Services**

Adamstown Railway Station opened in April 2007 and is located on the Dublin - Kildare rail line. The station continues to provide a valuable service to the residents of Adamstown and the surrounding Lucan area. Service levels have improved under Irish Rails 2013 time table, with 22 inbound and 20 outbound services stopping at Adamstown weekdays, 17 indound and 18 outbound services stopping at Adamstown on Saturday and 6 inbound and 6 outbound services stopping on a Sunday..



Adamstown Railway Station

	•	
AM peak	Adamstown / Heuston	
Weekdays Depart	(Mon-Sat) 7.04 7.25 7.54 8.12 8:28 9.03	
PM peak	Heuston / Adamstown	
Weekdays Depart	(Mon-Sat) 16.20 17.20 18.10 18.25	

Further information on larnrod Eireann Train services are available on www.irishrail.ie by calling the larnrod Eireann Information Line on 1850 366222, 09.00hrs to 17.00hrs, Monday to Saturday, excluding Public Holidays, or by calling the 24 Hour Talking Timetable on 1890 778899.

### **Bus Routes in Adamstown**

The community of Adamstown is served by the 25, 25a and 25b bus routes.

The 25b service runs from its terminus at Adamstown Train Station to the city centre. The service runs via Griffeen, Foxborough, Ballyowen and Liffey Valley Town Centre and connects to the 151 service at Foxborough.

The 25a service runs from Esker Church (close to The Paddocks) to the city centre. The service runs via Griffeen, Foxborough, Ballyowen and Liffey Valley Town Centre and connects to the 151 service at Foxborough.

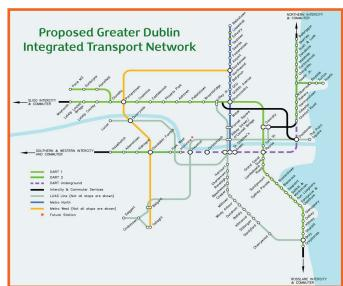
The 25 service runs from Dodsboro Road (west of The Paddocks) to the city centre via Lucan Village.

The 151 service runs from Foxborough to Docklands station. The 25a/b services connect to the 151 terminus at Foxborough. This service continues to provide an important transport link for the Adamstown community to major employment centres, hospitals and third-level education institutions.

### **DART Underground**

In November 2011 the government announced that the planned DART underground project would be deferred until 2016 at the earliest. In December 2011, a Railway Order permitting the construction of the project was granted in by An Bord Pleanala.

DART underground (Interconnector) is a planned railway tunnel that will run under the city centre of Dublin connecting Heuston Station with Pearse Station. DART underground would provide an underground link between the existing Northeast DART line between Malahide/Howth and Clontarf Road and the Western Rail line between Heuston and Hazelhatch, with new underground stations across Dublin's city centre at the Docklands, Pearse Station, St. Stephen's Green, Christchurch, and beneath Heuston Station. The project would also involve the construction of a new over ground station at Inchicore. The completion of the tunnel will also allow for the electrification of the Kildare line to Hazelhatch via Adamstown – Kildare Route Project Phase 2.



Map of Proposed Greater Dublin Integrated Transport Network



Image of Dart underground (Interconnector)

Further information on Dublin Bus services to Adamstown are available on <a href="www.dublinbus.ie">www.dublinbus.ie</a> or by calling Dublin Bus Customer Service on (01) 8734222

# Infrastructure progress

# **Progress on Infrastructure to Date**

The Adamstown Planning Scheme sets out a phasing plan that clearly identifies the infrastructure that is required to be delivered in tandem with each of the 13 phases of residential development within Adamstown.

To date there have been 1249 residential units completed and occupied within Adamstown. The infrastructure requirements for Phase 1a and Phase 1b (1,000 dwellings) has been delivered. The table below prodives an update on the delivery to date of infrastructure required for phases 2-4 (1,001 - 3,400 dwellings).



Phase	Planning Scheme requirements	Progress on delivery in 2010
	Loop Road 1 – existing eastern section of Tandy's Lane is subject to alternative access arrangements.	Completed to haul road standard early 2008.
	Link Road to the rear of existing Superquinn shopping centre.	Planning permission granted. Construction work not yet commenced. Planning reg ref SDZ07A/0012.
Phase 2	Adamstown Station access road adjoining the Dublin – Kildare railway line as a haul road	The eastern section of the station access road has been completed.
1001 – 1800 dwellings	Works to upgrade the existing Lucan- Esker and Lucan Low level pump stations	Works completed
	Construction of either a Secondary School or the first Primary School	First primary school opened 2007. Second primary school opened 2008. Secondary School opened 2009.
	Community Centre 1.	Planning permission granted. Construction work not yet commenced.
	Provision of surface water drainage works for the northeast and southeast drainage catchments on a pro-rata basis.	To be identified & provided on a pro-rata basis as part of planning applications for future development.
	Provide pro – rata crèche provision as per the Planning Scheme requirements	To be identified & provided on a pro-rata basis as part of planning applications for future development.
Phase 3 1801 – 2600 dwellings (Cont'd next page)	Provision of both sides of the Adamstown Link Road including a two-way dedicated busway	Completed and opened to public.
	QBC busway on Main Station Access Road	Initial section has been completed.
	District Centre busway loop road adjoining Adamstown Station	Planning permission granted. Construction work not yet commenced.
	Station access road adjoining the Dublin – Kildare railway line	Eastern section of station access road completed.
	Eastern section of the Loop Road around the Adamstown District Centre	Constructed to haul road standard.
	Construction of leisure centre, swimming pool & all-weather pitch	Planning permission granted. Construction work not yet commenced. Planning reg ref SDZ08A/0001.
	Northern Section of Loop Road 2 to replace western section of Tandy's Lane.	Initial section constructed. Construction work has not yet commenced on remaining section.
	Part of the northern section of Loop Road 3 as a haul road to facilitate the construction of the Tobermaclugg Pumping Station.	Initial section permitted .Construction work has not yet commenced.
	Tobermaclugg Pumping Station	Tobermaclugg Pump Station completed 2009.

# Infrastructure progress

Phase	Planning Scheme requirements	Progress on delivery in 2008
	Works to upgrade Tobermaclugg Stream between the SDZ lands and the N4 including the upgrade of Tubber Lane surface water drain.	Tobermaclugg Stream upgrade works substantially completed 2009.
Phase 3	Development of first phase of Adamstown District Centre Phase to include 3000 sq.m. of retail floorspace	Planning permission granted. Construction work not yet commenced. Planning reg ref SDZ08A/0002.
1801 – 2600 dwellings	Community Centre 2	No update.
	Provision of surface water drainage works required for the northeast and southeast drainage catchments on a pro-rata basis.	To be identified & provided on a pro-rata basis as part of planning applications for future development.
	Provide pro – rata crèche provision as per the Planning Scheme requirements	To be identified & provided on a pro-rata basis as part of planning applications for future development.
	Construction of post primary school with a minimum of 12no. classrooms of permanent construction	Secondary School completed September 2009.
	Tandy's Lane Park	Pre planning consultation on going. No planning application recieved to date.
	Community Centre 3	No update.
Phase 4 2601 – 3400 dwellings	Provide pro – rata crèche provision as per the Planning Scheme requirements	To be identified & provided on a pro-rata basis as part of planning applications for future development.
	New junction on the R403 Celbridge Road	No update.
	Both the Celbridge Link Road and the northern section of Loop Road 3 as haul roads	No update.
	Loop Road 2 (Adamstown Boulevard) as QBC route	No update.
	Provide pro – rata crèche provision as per the Planning Scheme requirements.	To be identified & provided on a pro-rata basis as part of planning applications for future development.

In addition to the significant progress made on the delivery of infrastructure required for phase 1a to phase 4, progress has also been made on some major elements of infrastructure required as part of future phases.

Phase	Planning Scheme requirements	Progress on delivery in 2008
	District Centre Loop Rd West of Adamstown Station	Permitted. Construction work not yet commenced.
Phase 5 3401 –4200	Doubling of the Dublin / Kildare railway line as part of KRP – to accommodate min 2000 peak hour direction trips serving Adamstown	Doubling of Dublin / Kildare route completed. No increase in services to date.
dwellings	Adamstown District Centre Phase 2	Planning permission granted. Construction work not yet commenced. Planning reg ref SDZ08A/0002.
	Central Boulevard Urban Park	No planning application recieved to date.
Phase 6 4201 – 5000 dwellings	Airlie Park	No planning application recieved to date.

# **Looking Ahead to 2013**

The focus for 2013 will be on continuing the delivery of family housing within Adamstown Square and The Paddocks areas. It is hoped that new residential launches during 2013 will bring new residents to both the northern and southern areas of Adamstown.

The process of taking in charge is expected to continue on an ongoing basis during 2013 as the residential developments that are fully occupied become fully completed to taking in charge standard.

In 2013, South Dublin County Council will carry out a review of the Planning Scheme in consultation with key stakeholders to ascertain whether a formal variation is necessary ahead of the 10th anniversary of the approval of the scheme in 2003. Any such review would seek to update the scheme while maintaining its core principles.

Adamstown continues to develop within the terms of a comprehensive and flexible Planning Scheme that maintains high standards in terms of best practice planning and high quality design.

Want to find out more about the Adamstown Development or check on its progress?

Visit the Adamstown Website at www.adamstown.le

Contact the Adamstown Project Team at
South Dublin County Council - The Planning Department, County Hall,
Tallaght, Dublin 24.
Phone - 01 4149000
Fax 01 4149104
F-mail - Info@adamstown.ie