### INTEGRATED CONSTRUCTED WETLANDS - DODDER VALLEY PARK

PROPOSED PART 8 TO BUILD TWO INTEGRATED CONSTRUCTED WETLANDS IN DODDER VALLEY PARK

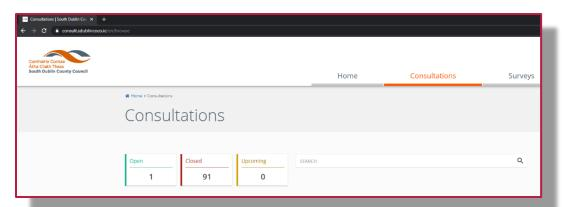
TO PURIFY STORMWATER DISCHARGING TO THE RIVER DODDER USING A NATURE BASED WETLAND SYSTEM

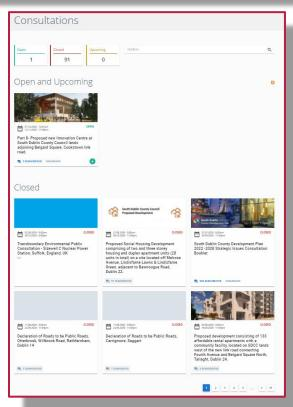


Prepared by Dublin Urban Rivers LIFE project

### CONTENTS

INTRODUCTION	
DUBLIN URBAN RIVERS LIFE PROJECT	
NEED FOR THE PROPOSAL	
POLICY CONTEXT FOR THE PROPOSAL	(
WHAT IS THE PROPOSAL?	
ENVIRONMENTAL REPORTS	8
WHAT ARE INTEGRATED CONSTRUCTED WETLANDS?	9
ADDED BENEFITS OF USING WETLANDS FOR WATER PURIFICATION	.10
WILL THE WETLAND BE SAFE?	. I
TYPICAL PLANTS SEEN AT A WETLAND	. L2
MAIN SPECIES PLANTED IN THE WETLAND	1.





### **INTRODUCTION**

The objective of this report is to describe the environmental needs for the Proposal, the reasons for choosing an integrated constructed wetland as an environmental solution, and the added combined benefits of the proposal.

This report should be read in conjunction with the environmental reports included with the Part 8 planning proposal package, in particular the Appropriate Assessment Screening report and the Environmental Impact Assessment Screening report.

A series of planning compliant drawings have been prepared and combined into one document as a pdf document for ease of downloading for consideration.

The proposal can be accessed on South Dublin County Council's public consultation portal <a href="https://consult.sdublincoco.ie/">https://consult.sdublincoco.ie/</a> and submissions on the proposal can be made using the portal or can be made in writing to the:

Senior Executive Officer,

Environment, Water and Climate Change Department,

South Dublin County Council,

County Hall,

Tallaght,

Dublin 24

Eircode: D24 YNN5



### **DUBLIN URBAN RIVERS LIFE PROJECT**

This Part 8 proposal is a component of the innovative Dublin Urban Rivers LIFE (DURL) project which is a collaborative project between South Dublin County Council (SDCC), Dun Laoghaire-Rathdown County Council and the EU LIFE Fund Programme. The project aims to transform water quality in a selection of rivers in both counties including the River Dodder, and this proposal is a key component in that transformation.

This project will five build integrated constructed wetlands at four strategic locations in South Dublin County for the purpose of purifying stormwater before it discharges to rivers. This purification step will improve the quality of receiving river water (including the River Dodder), provide flood alleviation, bioretention of particulates and nutrients, improve habitat conditions and biodiversity, and promote the relationship between green infrastructure and public wellbeing.

The project also aims to promote water quality improvement in urban areas in Ireland and Europe by making it quicker and cheaper to carry out domestic misconnection inspections using a Geographical Information System based approach, and provide a suite of educational information for homeowners and other stakeholders.

More information about the DURL project can be found at <a href="https://www.dublinriverlife.ie">www.dublinriverlife.ie</a>








## Kilnamanagh Tymon North Templeogue Willbrook Tallaght N81 Rethar than Willbrook Knocklyon

River Dodder urban catchment



R. Dodder weir Fort Bridge

### **NEED FOR THE PROPOSAL**

South Dublin County Council have recorded 8% domestic misconnection rates in housing estates in the county because of washing machines, dishwashers and sinks piped to the storm water drainage system. Dun Laoghaire-Rathdown County Council also found 8% of households were misconnected in their county. The effluent from these misconnected houses eventually flow to local rivers. This causes pollution of those rivers. These misconnections are a source of nutrient-enrichment and microbial contamination of impacted waterbodies including the River Dodder.

The mitigation of untreated domestic wastewater discharges to aquatic environments will be fundamental in meeting the objectives of the Water Framework Directive. This includes discharges from domestic misconnections and pollution from common urban areas such as roads and footpaths.

In the greater River Dodder catchment there are approximately 12,500 dwellings and associated roading and footpath infrastructure which, in combination, are a potential significant pressure on water quality to that river. As the urban catchment expands in the future this potential pressure will increase. Currently, the River Dodder frequently exceeds the prescribed maximum Good Status concentration of phosphorus and ammonia nutrients.

The multiple method approach of point source pollution removal and the building of a stormwater purification wetland, as per this proposal, is required if the river is to meet and maintain good and socially acceptable water quality and habitat standards.



R. Dodder sloped grassland– DR033 ICW proposed site



Objective HA (LV, DV, DM) To protect and enhance the outstanding natural character and amenity of the Liffey Valley, Dodder Valley and Dublin Mountains areas

### **Draft Biodiversity Action Plan for South Dublin County 2020-2026**

Action 3.3 In the preparation process for the SDCC Development Plan, innovative approaches to promote strategic biodiversity policies and objectives will be developed

### POLICY CONTEXT FOR THE PROPOSAL

The two main policy documents that apply at a county level are as follows:

 County Development Plan 2016-2022 and the Objectives within aim to protect and improve our environment including our river environment. The important Objectives this proposal aims to fulfil are:

### IE2 Objective 3:

To maintain and enhance existing surface water drainage systems in the County and promote and facilitate the development...including integrated constructed wetlands...to protect water quality, and

### IE2 Objective 6:

To promote and support the retrofitting of Sustainable Urban Drainage Systems (SUDS) in established urban areas, including integrated constructed wetlands.

2. **River Basin Management Plan 2018-2021** which requires South Dublin County Council to restore (river) water quality to Good status by 2027.

The Council has a commitment in the Dublin Urban Rivers LIFE project to build 5 Integrated Constructed Wetlands (ICWs) in public parks in SDCC area, as part of that comprehensive project.

The proposal also feeds into the Biodiversity Action Plan through the innovative Dublin Urban Rivers LIFE project.



### WHAT IS THE PROPOSAL?

The proposal is to take a portion of the total stormwater flow from two existing polluted stormwater drainage pipes [outfall codes DR033 & DR035] in Dodder Valley Park, route those flows through two wetlands in the park to purify that water, and then let that purified water flow into the River Dodder via a new outfall for DR033 and the existing outfall for DR035. The steps in the process of implementing the Proposal are as follows:

- Determine the need of the Proposal
- Find a site where a wetland can physically be built
- Ensure that site has no endangered plants or animals living there
- Ensure there are no archaeological structures on the site
- Ensure the proposal meets County Development Plan requirements
- Create a design proposal and bring it to the public for consultation and bring it through the planning process
- If the proposal is successful in the planning process, then prepare detail design drawings and specifications
- Tender for, and build the wetland

Once the wetlands are built, schedule their long-term maintenance and care work to South Dublin County Council's Parks Department and Water Pollution Section.

It is worth noting the concept of building a wetland in a public park is not new to Dublin and two good examples are Kilbogget Park in Dun Laoghaire-Rathdown County and Tolka Valley Park in Dublin City. These wetlands are well established and provide multiple benefits to the citizens and local authorities of those areas. There are other wetlands built in other counties totalling over 100 at present. Their main purpose is to purify polluted water using a treatment system (the wetland) that is natural.

### **Appropriate Assessment Screening Report**

"In view of best scientific knowledge therefore, this report concludes that the proposed ICW development at Dodder Valley Park, individually or in combination with another plan or project, is not likely to have a significant effect on European sites under Article 6 of the Habitats Directive (92/43/EEC) in light of their conservation objectives. The proposed development does not require Appropriate Assessment."

### **Environmental Impact Assessment Screening Report**

"Having regard to the nature and limited scale of proposed development and to the limited nature of environmental sensitivities the Preliminary Examination has concluded that there is no real likelihood of significant effects on the environment arising from the proposed ICW development at Dodder Valley Park.

The need for further screening for Environmental Impact Assessment (EIA) or for Environmental Impact Assessment (EIA) can therefore be excluded on the basis of the Preliminary Examination, in accordance with article 120(1)(b)(i) of the Planning and Development Regulations 2001-2019."

### **Ecological Baseline Report**

"The locations for these ICWs locations are dominated by improved grasslands and/or managed habitat features which can be classified as being of low ecological value. There were no species listed in the FPO nor any rare/protected faunal species found in the footprint of any of the proposed ICW sites."

"There is a small stand of Japanese knotweed and one Annex I habitat found within the 150 m buffer zone for the eastern ICW, but neither fall directly within the footprint of the ICW itself."

### **ENVIRONMENTAL REPORTS**

The Council commissioned several environmental field assessments and reports for the purpose of ensuring the Proposal was not going to harm our natural environment and are submitted as part of the statutory requirements of the planning process. Those reports we as follows:

- Appropriate Assessment Screening report
- Environmental Impact Assessment Screening report
- Ecological Baseline report

### And

Archaeology & Built Heritage Assessment report

The Appropriate Assessment Screening report prepared by the environmental consultant Brady Shipman Martin stated in their overall conclusion the proposal to build a wetland is not likely to have any significant effect on environmentally conserved sites.

The Environmental Impact Assessment Screening report concluded due to the limited scale of the wetland and the limited sensitivities of the build location the proposal is unlikely to have any significant effect on the local environment.

The Ecological Baseline report, prepared by the consultants Roughan & O'Donovan, notes the location of the proposed wetland is improved grassland, which is of low ecological value, and no sensitive or protected species were found at the footprint of the proposed wetland.

Finally, the Archaeology and Built Heritage report noted, "There are no known archaeological monuments or protected structure within the footprint of the proposed ICW's" and "It is advised that the proposed ground works be archaeologically monitored during construction to record any potential sub surface features".

# Department of the Environment, Heritage and Local Government Integrated Constructed Wetlands Guidance Document for Farmyard Soiled Water and Domestic Wastewater Applications





### WHAT ARE INTEGRATED CONSTRUCTED WETLANDS?

The Department of the Environment, Heritage and Local Government's Integrated Constructed Wetlands (ICWs) documents sets out the principles of operation and build for ICWs in the context of Ireland. It notes.

"An 'Integrated Constructed Wetland' (ICW) is a series of shallow, interconnected, emergent-vegetated, surface-flow wetland compartments that receivelintercept water flows from a variety of sources."

The intention of the proposed ICW is to optimise stormwater treatment and integrate the benefits from its associated wetland infrastructure to deliver a wide range of environmental returns, such as the protection and enhancement of biodiversity, the delivery of good ecological status of rivers, the protection of fisheries and improved landscape aesthetics.

The general construction of the ICWs is they have a standing water depth of approximately 30 cm, are planted with a variety of native Irish wetland plants. They are sparsely planted in the beginning and within a few years they form lush wetlands. They are low maintenance water purification systems with the added benefit of high-density biodiversity, and are visually appealing





### ADDED BENEFITS OF USING WETLANDS FOR WATER PURIFICATION

The Department elaborates that by using a nature-based water purification system such as an ICW there are wider benefits.

"By adopting and implementing a strategy that integrates the management of land, water and biological resources, whilst promoting conservation and sustainable use in an equitable way, the ICW concept addresses the objectives of the EU Water Framework Directive (WFD) and has further advantages."

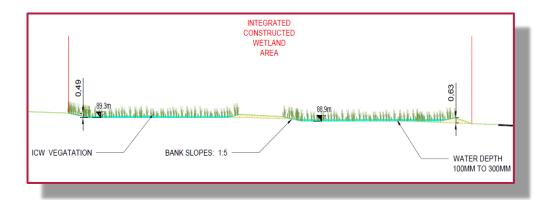
And go on to state,

"Wetlands are havens for aquatic and semi-aquatic life, both animal and plant. Over 60% of all known Irish macroinvertebrates (aquatic insect life) have been recorded in the ICW systems in the Anne Valley in Co. Waterford."

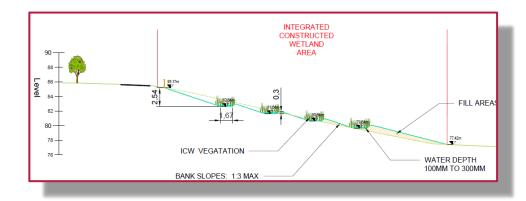
The preliminary feasibility report prepared for the Dublin Urban Rivers LIFE by Vesi Environmental Ltd notes.

"The performance of all monitored ICW systems over the past 20 years have shown them to be sustainable efficacious treatment additions to the Irish landscape whilst also providing many important additional ecosystem services. The major advantage of the ICW approach is that it explicitly looks for wider societal gains through the use of reanimated wetlands in dealing with water-vectored pollutants. The approach is broadly one that optimises benefits rather than simply maximising for pollution control alone."

Overall, the proposal to build two wetlands in Dodder Valley Park will positively contribute to the biodiversity of aquatic plants, insects, frogs and newts, and to the variety of border plants which will add to the pollinator credentials of the Park. It will also positively contribute the county's Climate Change Action Plan 2019-2024 as the ICWs are expected to remove (sequester) carbon from the atmosphere each year.



Typical section design of the proposed DR035 wetland with gentle sloping edges



Typical section design of the proposed DR033 wetland with gentle sloping edges

### WILL THE WETLAND BE SAFE?

The proposed wetlands will be built with safety in mind.

The proposed wetlands will have a typical standing water depth of 30 cm or approximately. Ift. which is less than the adjacent River Dodder in low flow. However, the main difference is the wetlands will have a limit to the amount of water it can accept and therefore, the depth of water in the wetlands will not fluctuate very much over the year.

The wetlands are also expected to be less than I meter below the existing ground level at their deepest point and are on average 0.5 meter below existing ground level. Essentially, a wetland is like having a large shallow bowl inserted into the grass at the proposed location.

The sides of the DR035 wetland will also have a slope gradient of minimum 1:5. This means, for every meter below ground level the side would be 5 metres wide sloping back up to ground level. This will ensure a very safe and gentle slope. The edge of the 'wet' part of the wetland will also have a gentle slope. The overall finish of the periphery of the proposed wetland is to have a dry zone, then slightly moist/wet ground, then slightly soggy and then wet zone with plants growing in each of these zones. The DR033 wetland slopes will be similar to the existing landscape and may include small fencing in-keeping with the Council's Park Department standards for such a development. Please see separate Proposal drawings document for detail.

Finally, the sloped periphery of the wetland will be planted with appropriate plants which are expected to assist park users in identifying the boundary of the wetland.

### TYPICAL PLANTS SEEN AT A WETLAND

Table provided by Vesi Environmental Ltd.

Table 3: Example wetland species

Glyceria maxima

Carex riparia

Typha latifolia

Iris pseudacorus

Typha angustafolia

Ranunculus lingua

Lythrum salicaria

### MAIN SPECIES PLANTED IN THE WETLAND

Table provided by Vesi Environmental Ltd.

Table 1: Main species used in ICW									
Botanical name	Common	Flowering period	Max height	Max water depth	Summer	Winter			
Glyceria maxima	Reed sweet grass	Jun – Aug	2.5m	0 – 60cm					
Carex riparia	Common sedge	May – Jun	1.5m	0 – 30cm					

Botanical name	Common name	Flowering period	Max height	Max water depth	Summer	Winter
Typha latifolia	Reed mace	Jun – Aug	2.5m	10 – 80cm	G USG Herbarium Paulos Juniosa.	
Iris pseudacorus	Yellow flag iris	May – Jun	1.0m	0 – 20cm		Deciduous  Not visible in winter
	Small reed mace	Jun - Jul	3.0m	0 – 15cm		